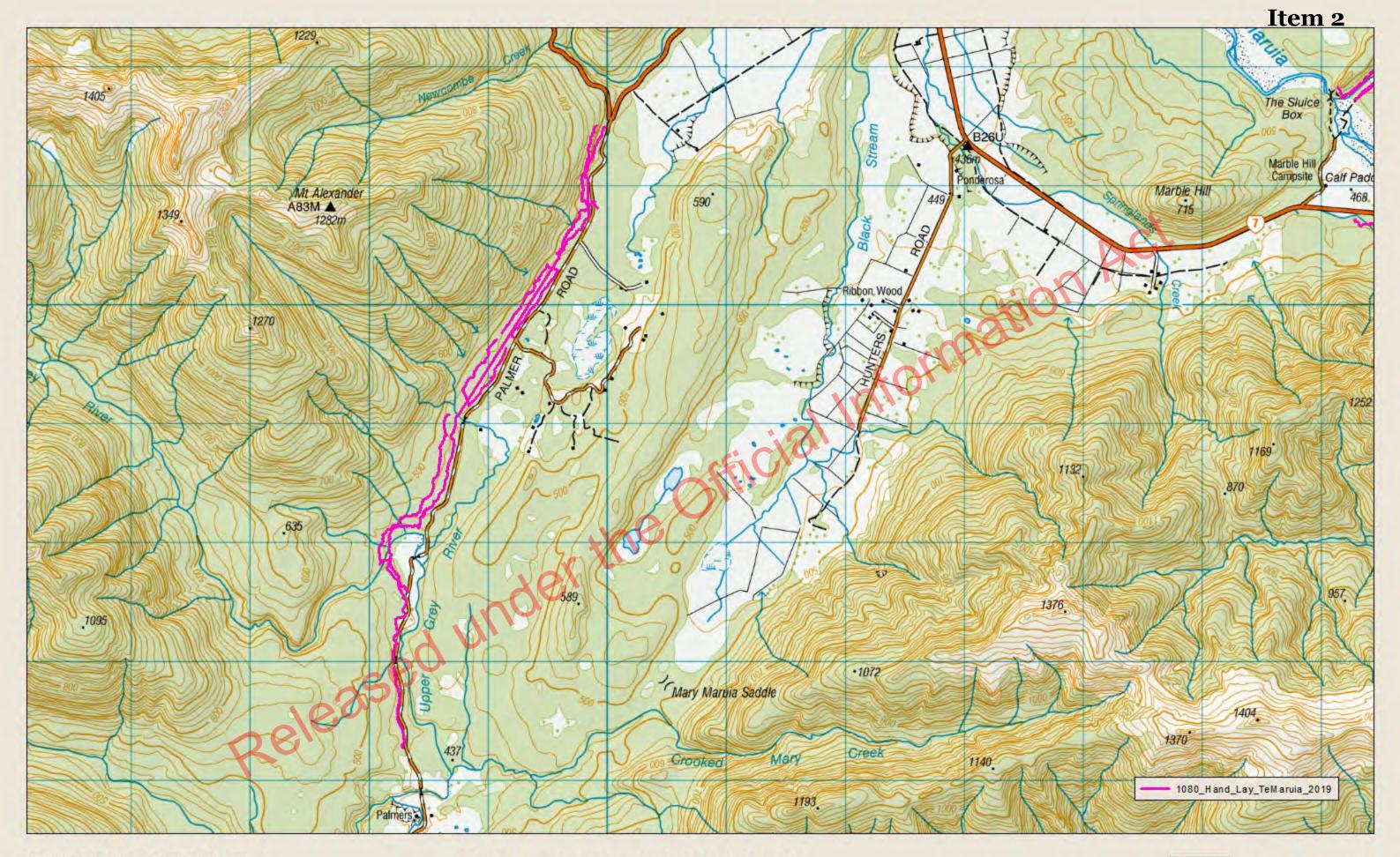




Department of Conservation Te Papa Atawhai Te Maruia -Toxic Sow Flight Lines Aerial Predator Control 2019 Treatment date: 01-03/11/2019



NZGD 2000 New Zealand Transverse Mercator Not for navigation | 1:180,000 Crown Copyright Reserved | NZTopo, © Crown DOC, Geospatial Services | 19/11/2019

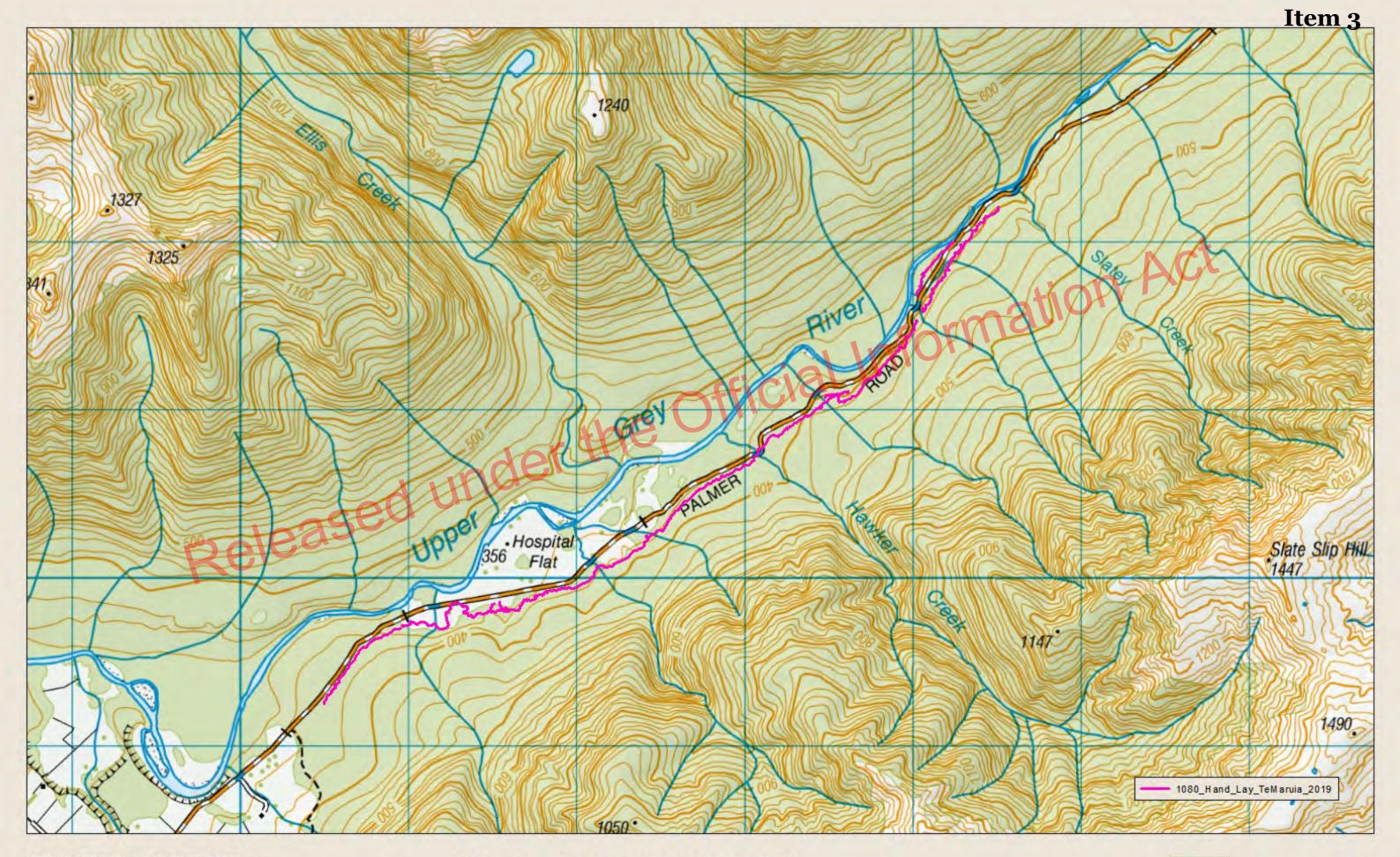


NZGD 2000 New Zealand Transverse Mercator Not for publication nor navigation Crown Copyright Reserved 1:28,000 NZTopo, © Crown Produced by : [9(0) on 29/11/2019 Te Maruia Ground 1080 2019 Hand Laid Bait lines Upper Palmer Road

File path: 0:\GIS_Users\Greymouth\Data\Biodiversity\1080Aerial_Operations_Greymouth\TeMaruia_2019_20_BFOB\BFOB_2019_20.mxd



Department of Conservation Te Papa Atawbai

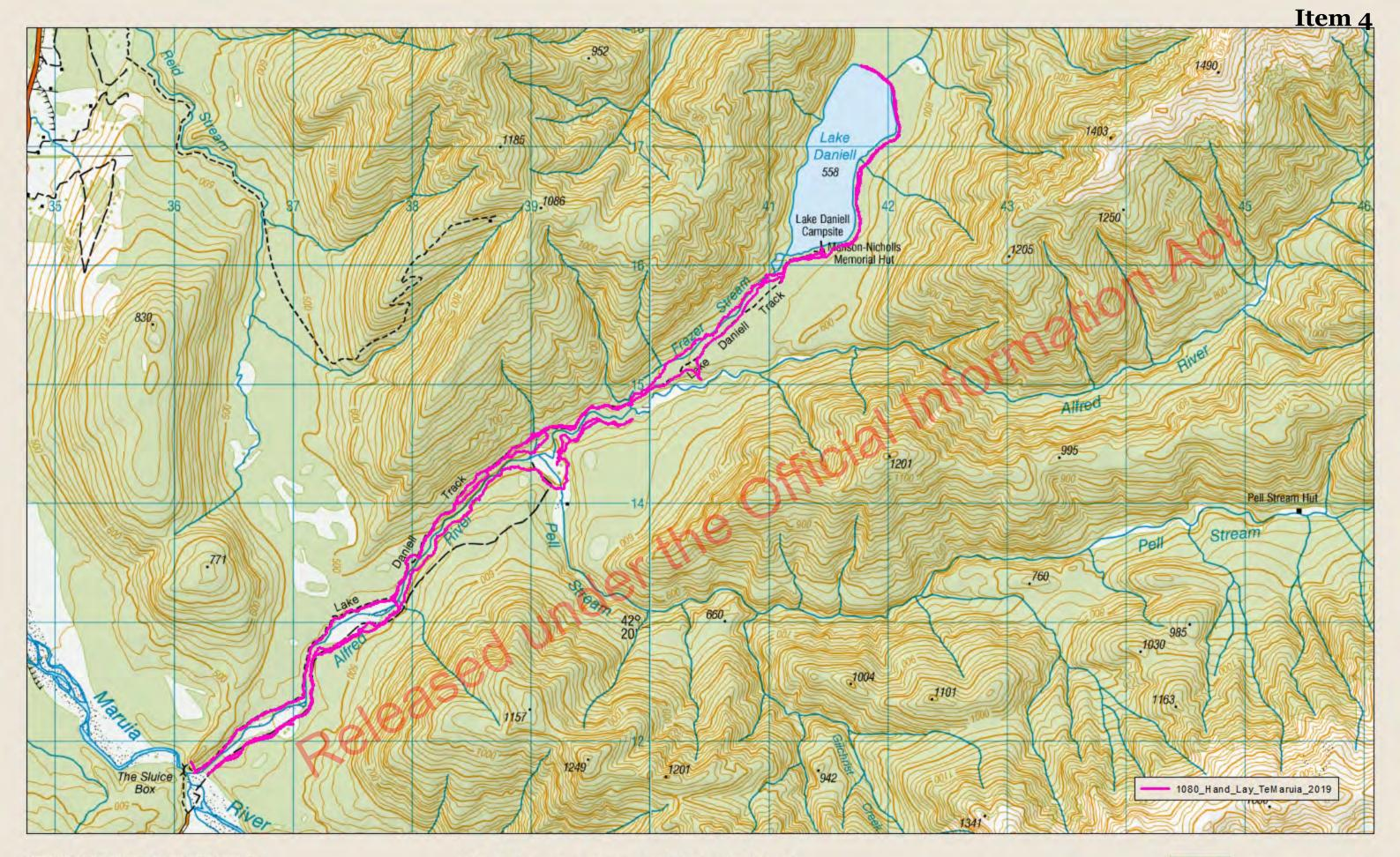


NZGD 2000 New Zealand Transverse Mercator Not for publication nor navigation Crown Copyright Reserved 1:19,797 NZTopo, © Crown Produced by $\frac{$9(2)(9),9(2)}{(9)(0)}$ on 29/11/2019 Te Maruia Ground 1080 2019 Hand Laid Bait lines Lower Palmer Rd

File path: 0:\GIS_Users\Greymouth\Data\Biodiversity\1080Aerial_Operations_Greymouth\TeMaruia_2019_20_BFOB\BFOB_2019_20.mxd



Department of Conservation Te Papa Atawbai

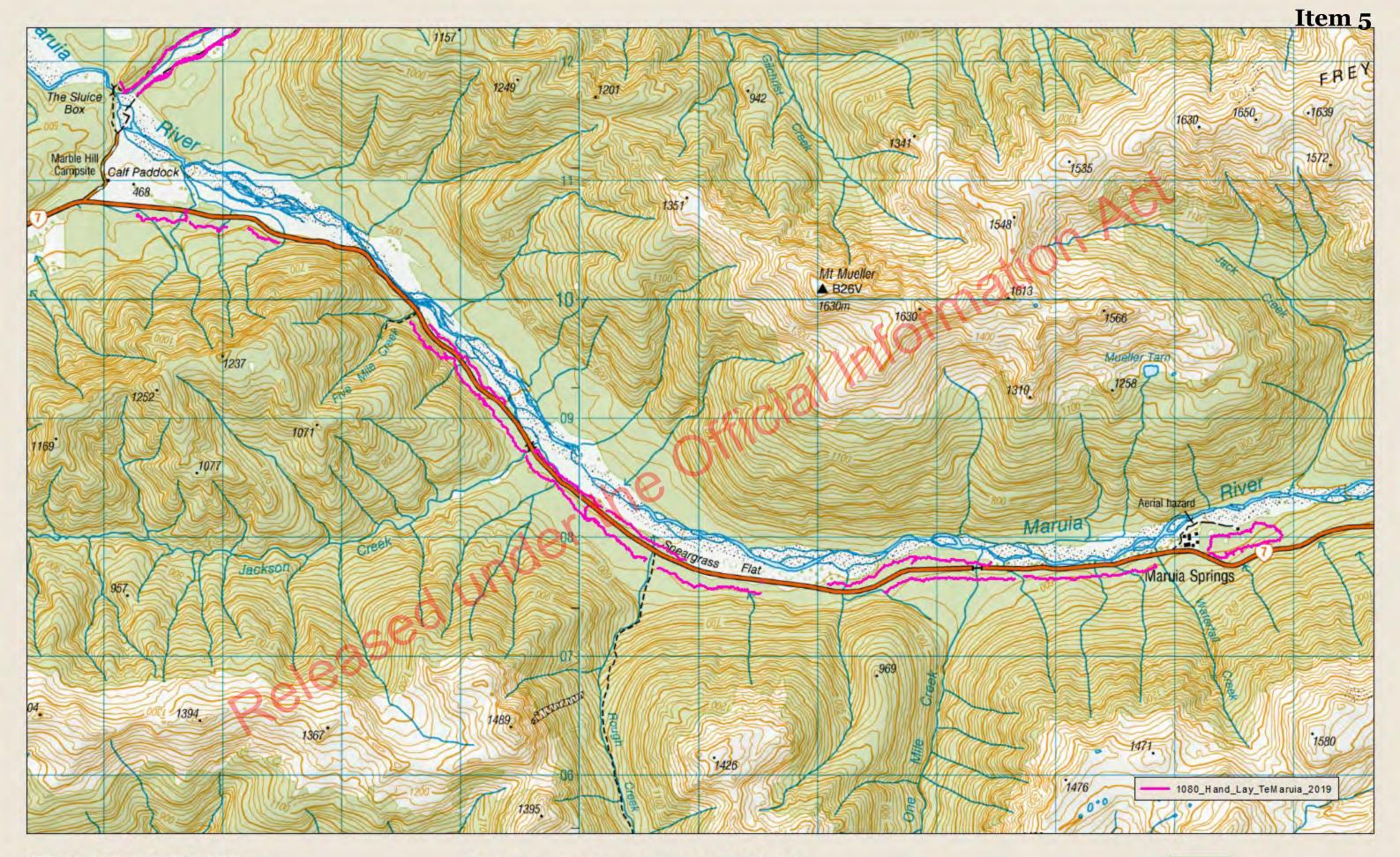


NZGD 2000 New Zealand Transverse Mercator Not for publication nor navigation Crown Copyright Reserved 1:28,000 NZTopo, © Crown Produced by $\frac{$9(2(a),9(2)(g))}{(g)}$ on 29/11/2019 Te Maruia Ground 1080 2019 Hand Laid Bait lines Lake Daniell Track

File path: 0:\GIS_Users\Greymouth\Data\Biodiversity\1080Aerial_Operations_Greymouth\TeMaruia_2019_20_BFOB\BFOB_2019_20.mxd



Department of Conservation Te Papa Atawbai



NZGD 2000 New Zealand Transverse Mercator Not for publication nor navigation Crown Copyright Reserved 1:28,000 NZTopo, Crown Produced by \$9(2)(a), 9(2)(g) on 29/11/2019

N

Te Maruia Ground 1080 2019 Hand Laid Bait lines State Highway 7

File path: Q:\GIS_Users\Greymouth\Data\Biodiversity\1080Aerial_Operations_Greymouth\TeMaruia_2019_20_BFOB\BFOB_2019_20.mxd



Department of Conservation Te Papa Atawbai